#### GEO-TECHNOLOGY ASSOCIATES, INC.

GEOTECHNICAL AND ENVIRONMENTAL CONSULTANTS





May 29, 2024

Delaware Department of Natural Resources and Environmental Control Delaware Coastal Programs 100 West Water Street, Suite 7B Dover, Delaware 19904

Re: Coastal Zone Management Act Federal Consistency

\*\*DEMEC Service Lateral(Locations 5A & 5B) Internal Line Inspections\*\*

New Castle & Kent County, Delaware

To Whom It May Concern:

On behalf of Eastern Shore Natural Gas (Applicant), Geo-Technology Associates, Inc. (GTA) is submitting this application to install permanent above-ground piping and valves that are being added to the existing 8-inch diameter pipeline system (known as the DEMEC Service Lateral). Ground disturbance will take place install a driveway, piping & valves, construct fence and install stone within the fenced areas. To facilitate the Application's review, GTA is submitting the following information for your review and processing:

- 1. Completed Coastal Zone Management Act Federal Consistency Form;
- 2. Site Location Map;
- 3. USGS Topographic Map; and,
- 4. 2024 ILI Locations 5A\_5B Sketches, prepared by Morris & Ritchie Associates, Inc.

The applicant, Eastern Shore Natural Gas (ESNG) is proposing to conduct internal line inspections within the 8-inch diameter DEMEC Service Lateral. The Applicant proposes this work in order to make the existing pipeline capable of conducting internal inspections as required by federal law through the Pipeline and Hazardous Materials Safety Administration (PHMSA). Ground disturbance will take place to construct the inline inspection tool launching and receiving locations. Location 5A is located at the corner of Clayton Delaney Road and Duck Creek Road (SR 15) in the Clayton area of New Castle County. Location 5B is located east of the Conrail Railroad and west of Artisan Drive in the Smyrna area of Kent County, Delaware. No direct impact to wetlands or waterbodies are proposed.

Delaware Department of Natural Resources and Environmental Control Re: *DEMEC Service Line (Locations 5A & 5B) Internal Line Inspections* May 29, 2024
Page 2

GTA is confident that the enclosed information for the DEMEC Service Lateral Internal Line Inspections Activities satisfies the general and regional conditions for the Coastal Zone Management Act. Should you have any questions or need additional information, please contact this office at (410) 515 9446.

Sincerely, **GEO-TECHNOLOGY ASSOCIATES, INC.** 

Josh Riding Environmental Scientist

T. Andy Stansfield, Jr. Vice President

CEL/JSR/TAS 22755x05

L:\Shared\Project Files\2024\22755x05 - 2024 ILI Project - Location 5\WET\Reports - Permitting\DE CZM\22755x05 CZM Cover Letter.doc

# Completed Coastal Zone Management Act Federal Consistency Form

#### Delaware Department of Natural Resources and Environmental Control Delaware Coastal Management Program



nitialReview:	
Updated On:	
Complete:	
Officia	l Use Only

# Coastal Zone Management Act Federal Consistency Form

This document provides the Delaware Coastal Management Program (DCMP) with a Federal Consistency Determination or Certification for activities regulated under the Coastal Zone Management Act of 1972, as amended, and NOAA's Federal Consistency Regulations, 15 C.F.R. Part 930. Federal agencies and other applicants for federal consistency are not required to use this form; it is provided to applicants to facilitate the submission of a Consistency Determination or Consistency Certification. In addition, federal agencies and applicants are only required to provide the information required by NOAA's Federal Consistency Regulations.

Proje	ect/Activity Name:				
I. Cont	I. Federal Agency or Non-Federal Applicant Contact Information:  Contact Name/Title:				
Fede	eral Agency Contractor Nar	me (if applicable):			
Federal Agency:  (either the federal agency proposing an action or the federal agency issuing a federal license/permit or financial assistance to a non-federal applicant)					
Maili	ng Address:				
City: State:		State:	Zip Code:		
E-ma	E-mail:		Telephone #:		
II.	Federal Consistency Ca	ntegory:			
	Federal Activity or Develo (15 C.F.R. Part 930, Subp	Subpart C) Federal License or Permit Activit	Federal License or Permit Activity (15 C.F.R. Part 930, Subpart D)		
	Outer Continental Shelf A (15 C.F.R. Part 930, Subp		Federal License or Permit Activity which occurs wholly in another state (interstate consistency		
	Federal Financial Assista (15 C.F.R. Part 930, Subp		activities identified in DCMP's Policy document)		
III.	III. Detailed Project Description (attach additional sheets if necessary):				

<b>/</b> .	General Analysis of Coastal Effects (attach additional sheets if necessary).
	Detailed Analysis of Consistency with DCMP Enforceable Policies (attach additional sheets if necessary):
۰.	licy 5.1: Wetlands Management
_	ncy 5.1. Wettands Management
· ·	licy 5.2: Beach Management
	incy 3.2. Deach Management
	Lieu F. 2. Constal Matera Management (includes wells, water supply, and starmwater management. Attach additional shoots if necess
_	licy 5.3: Coastal Waters Management (includes wells, water supply, and stormwater management. Attach additional sheets if necess
0	licy 5.4: Subaqueous Land and Coastal Strip Management
0	licy 5.5: Public Lands Management

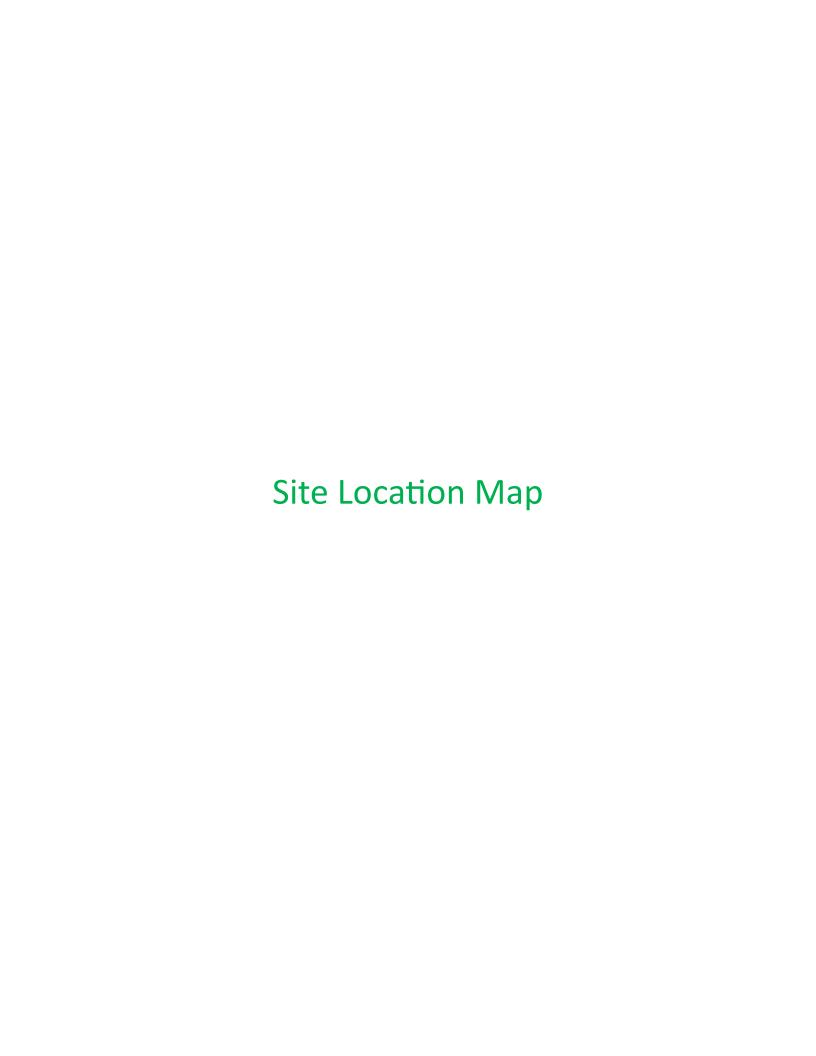
Policy 5.6: Natural Lands Management
Policy 5.7: Flood Hazard Areas Management
Policy 5.7: Flood Hazard Areas Management
Policy 5.8: Port of Wilmington
Policy 5.9: Woodlands and Agricultural Lands Management
Policy 5.10: Historic and Cultural Areas Management
Policy 5.11: Living Resources
- construction of the contract
Policy 5.12 Mineral Resources Management

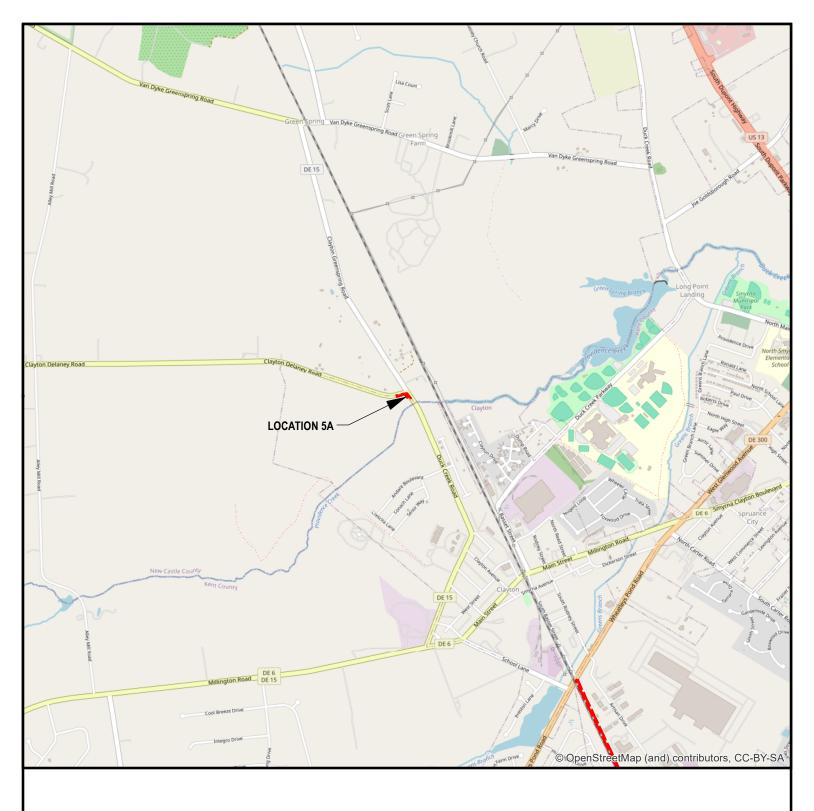
Policy 5.13: State Owned Coastal Recreation and Conservation		
Policy 5.14: Public Trust Doctrine		
Policy 5.15: Energy Facilities		
Policy 5.16: Public Investment		
Policy 5.17: Recreation and Tourism		
Policy 5.18: National Defense and Aerospace Facilities		
Policy 5.19: Transportation Facilities		

Poli	cy 5.20: Air Quality Manageme	nt		
Polic	cy 5.21: Water Supply Manage	ment		
Polic	cy 5.22: Waste Disposal Manag	gement		
Polic	cy 5.23: Development			
Poli	cy 5.24: Pollution Prevention			
Poli	cy 5.25: Coastal Management (	Coordination		
VI.	JPP and RAS Review (Check	c all that apply):		
			Permit Processing	and/or Regulatory Advisory Service meeting?
		_		
	☐ JPP	☐ RAS		None
	*If ves. provide the date of the r	meeting(s):		

attach details)

VII.	Statement of Certification/Determination and Signature (Check one and sign below):					
	<b>FEDERAL AGENCY CONSISTENCY DETERMINATION.</b> Based upon the information, data, and analysis included herein, the federal agency, or its contracted agent, listed in (I) above, finds that this proposed activity is consistent to the maximum extent practicable with the enforceable policies of the Delaware Coastal Management Program.					
	OR					
	FEDERAL AGENCY NEGATIVE DETERMINATION. Based upon the information, data, and analysis included herein, the federal agency, or its contracted agent, listed in (I) above, finds that this proposed activity will not have any reasonably foreseeable effects on Delaware's coastal uses or resources (Negative Determination) and is therefore consistent with the enforceable policies of the Delaware Coastal Management Program.					
	OR					
	NON-FEDERAL APPLICANT'S CONSISTENCY CERTIFICATION. Based upon the information, data, and analysis included herein, the non-federal applicant for a federal license or permit, or state or local governmen agency applying for federal funding, listed in (I) above, finds that this proposed activity complies with the enforceable policies of the Delaware Coastal Management Program and will be conducted in a manner consisten with such program.					
	Signature: Maule C Parl				I	
Print	ed Name:			Date:		
Pursuant to 15 C.F.R. Part 930, the Delaware Coastal Management Program must provide its concurrence with or objection to this consistency determination or consistency certification in accordance with the deadlines listed below. Concurrence will be presumed if the state's response is not received within the allowable timeframe.  Federal Consistency Review Deadlines:						
			60 days with option to extend an additional 15 days or stay review (15 C.F.R. § 930.41)			
Federal License or Permit (15 C.F.R. Part 930, Subpart D)			Six months, with a status letter at three months. The six month review period can be stayed by mutual agreement. (15 C.F.R. § 930.63)			
Outer Continental Shelf Activity (15 C.F.R. Part 930, Subpart E)		Six months, with a status letter at three months. If three month status letter not issued, then concurrence presumed. The six month review period can be stayed by mutual agreement. (15 C.F.R. § 930.78)				
Federal Financial Assistance to State or Local Governments (15 C.F.R. Part 930, Subpart F)		State Clearinghouse schedule				
OFFI	CIAL USE ONLY:					
Revi	ewed By:	Fed Con ID:		Date Receive	ed:	
Publi	c notice dates: to		Comments Re	ceived: N	O YES [attach comments]	
Decision type: (objections or conditions		_ Decision Date:				











JOB NO.

#### GEO-TECHNOLOGY ASSOCIATES, INC.

**GEOTECHNICAL AND ENVIRONMENTAL CONSULTANTS**3445-A BOX HILL CORPORATE CENTER DRIVE

ABINGDON, MARYLAND 21009 PHONE: 410-515-9446 FAX: 410-515-4895 WWW.GTAENG.COM

© GEO-TECHNOLOGY ASSOCIATES, INC.

DATE:

1"=2,000'

SITE LOCATION MAP **DEMEC SERVICE LINE (LOCATION 5A)** 

NEW CASTLE COUNTY, MARYLAND

•

SCALE:

22755X05

DRAWN BY:

MAY 8, 2024

REVIEW BY:

MAJ/TAS

FIGURE: 5A









### GEO-TECHNOLOGY ASSOCIATES, INC.

GEOTECHNICAL AND ENVIRONMENTAL CONSULTANTS

3445-A BOX HILL CORPORATE CENTER DRIVE ABINGDON, MARYLAND 21009 PHONE: 410-515-9446 FAX: 410-515-4895 WWW.GTAENG.COM

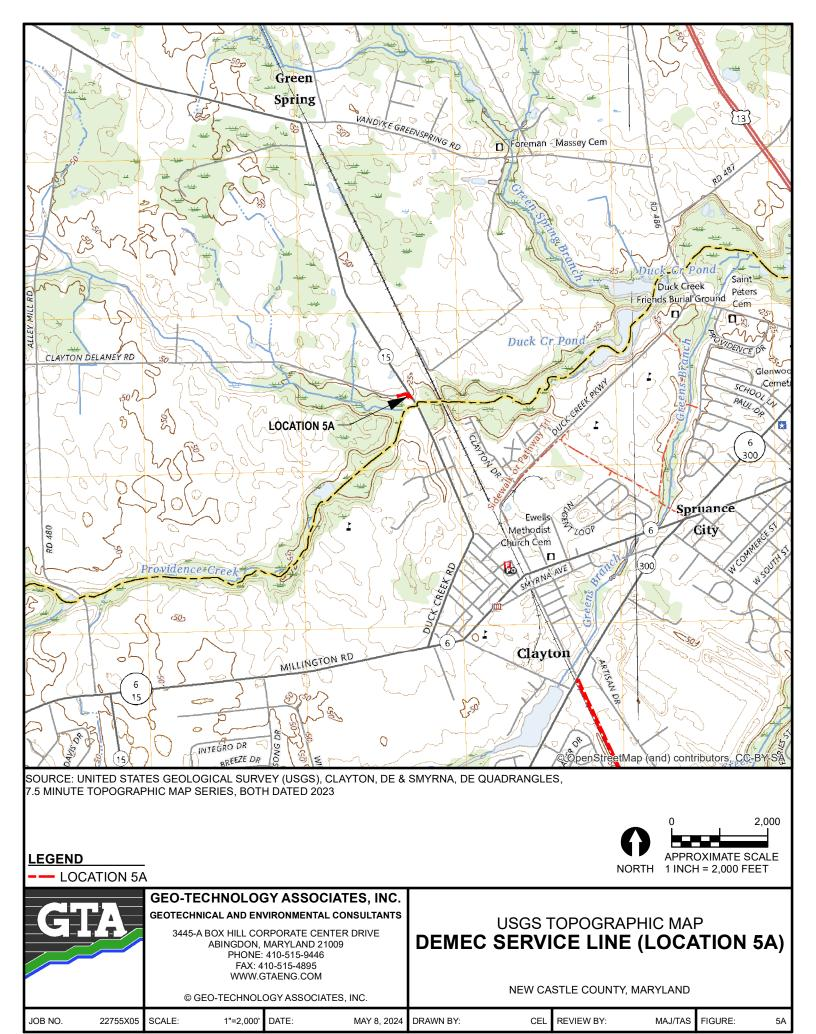
© GEO-TECHNOLOGY ASSOCIATES, INC.

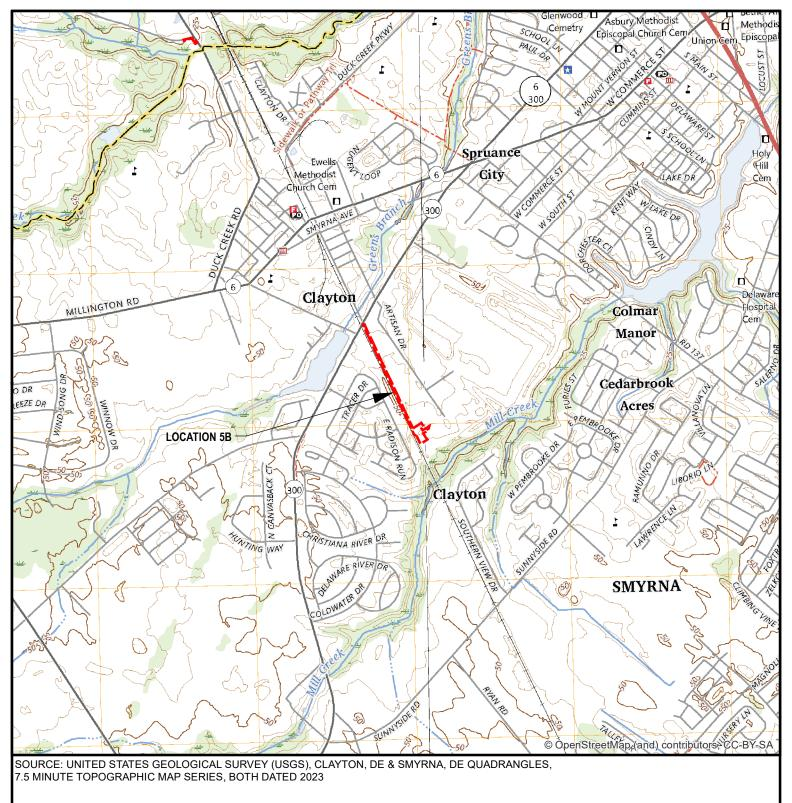
SITE LOCATION MAP **DEMEC SERVICE LINE (LOCATION 5B)** 

KENT COUNTY, MARYLAND

JOB NO. 22755X05 SCALE: 1"=2,000" DATE: MAY 8, 2024 DRAWN BY: CEL REVIEW BY: MAJ/TAS FIGURE:









- LOCATION 5B





## GEO-TECHNOLOGY ASSOCIATES, INC. GEOTECHNICAL AND ENVIRONMENTAL CONSULTANTS

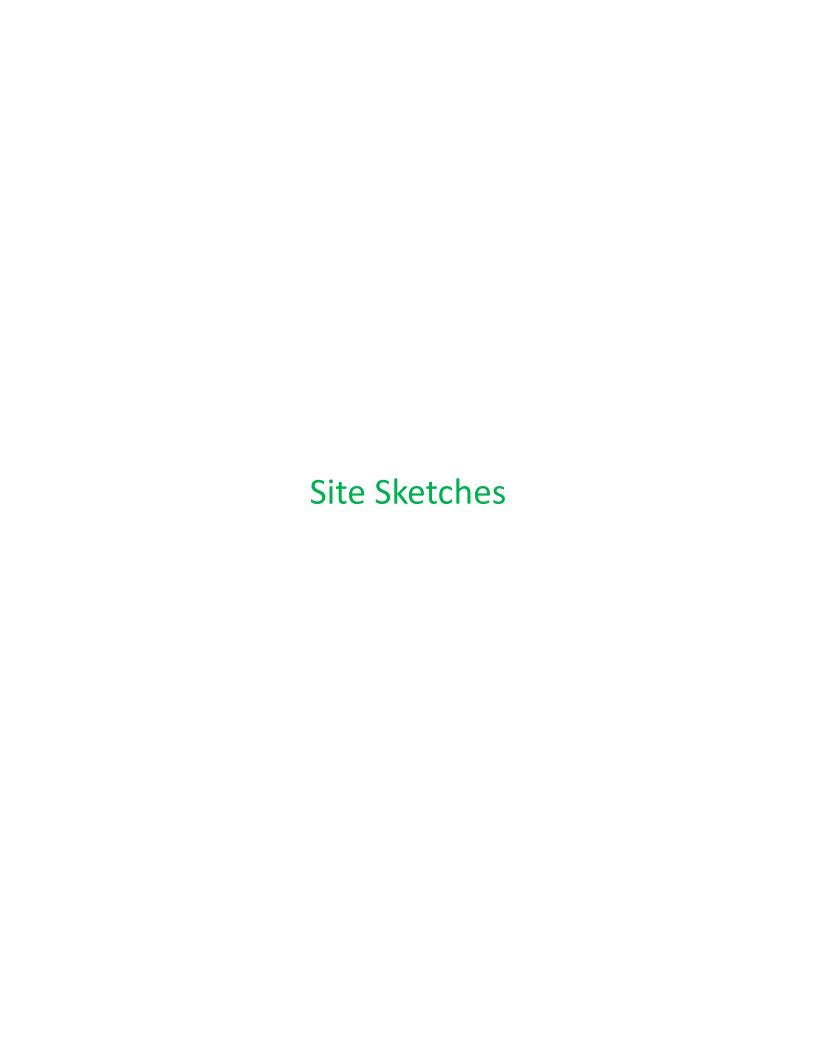
3445-A BOX HILL CORPORATE CENTER DRIVE ABINGDON, MARYLAND 21009 PHONE: 410-515-9446 FAX: 410-515-4895 WWW.GTAENG.COM

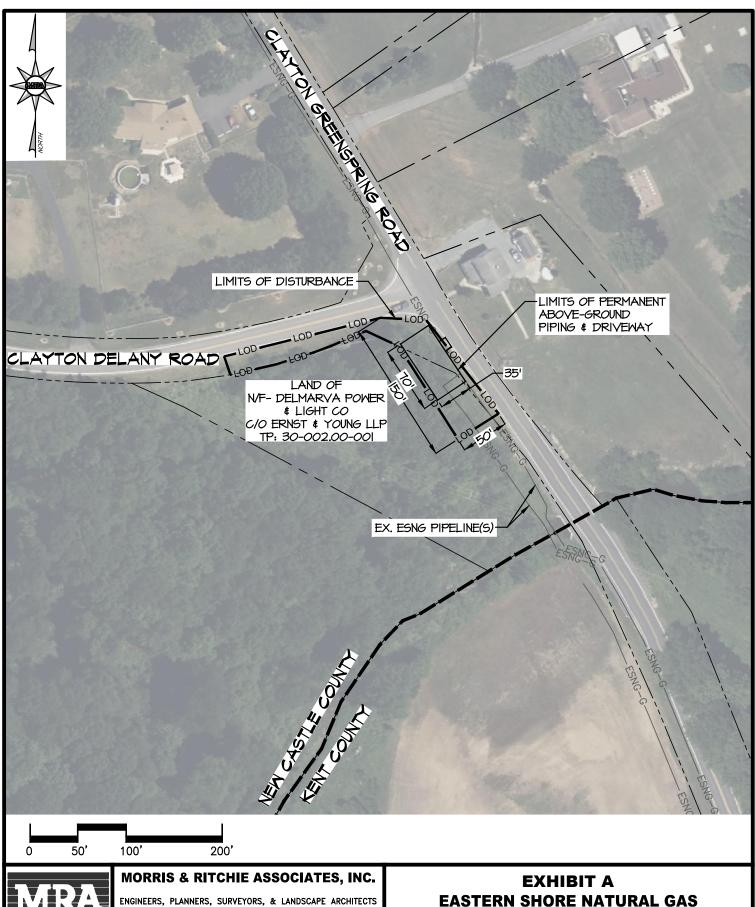
© GEO-TECHNOLOGY ASSOCIATES, INC.

## USGS TOPOGRAPHIC MAP **DEMEC SERVICE LINE (LOCATION 5B)**

KENT COUNTY, MARYLAND

JOB NO. 22755X05 SCALE: 1"=2,000" DATE: MAY 8, 2024 DRAWN BY: CEL REVIEW BY: MAJ/TAS FIGURE: 5B





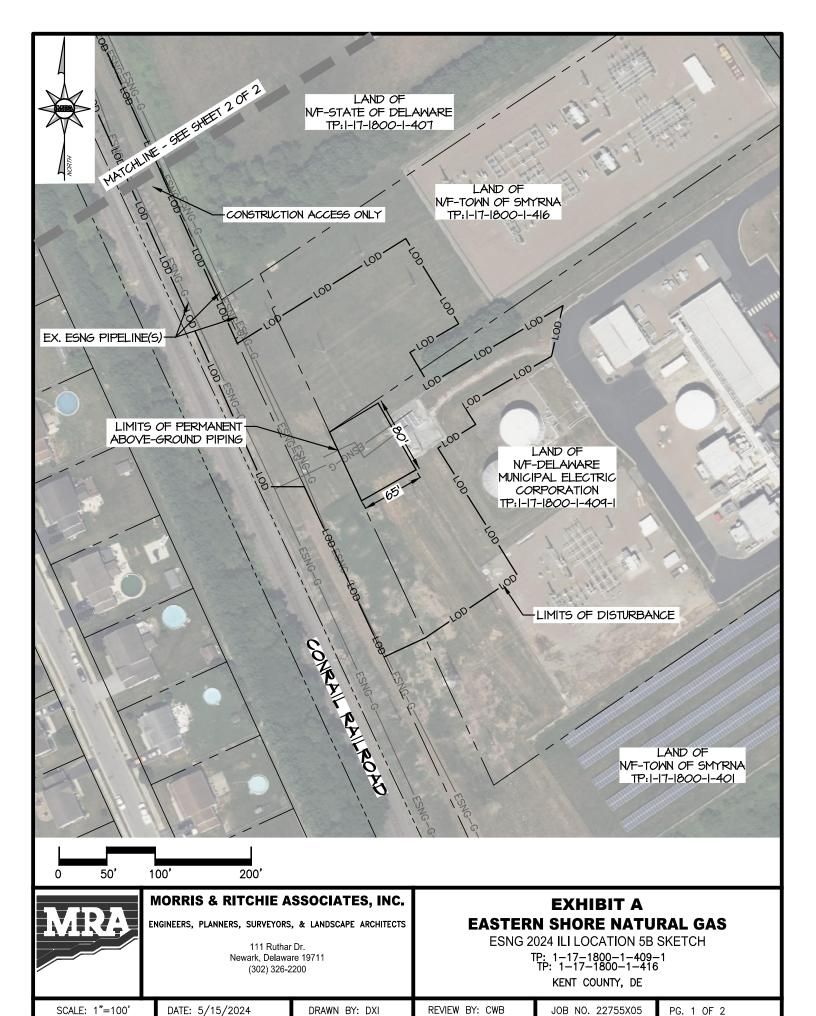


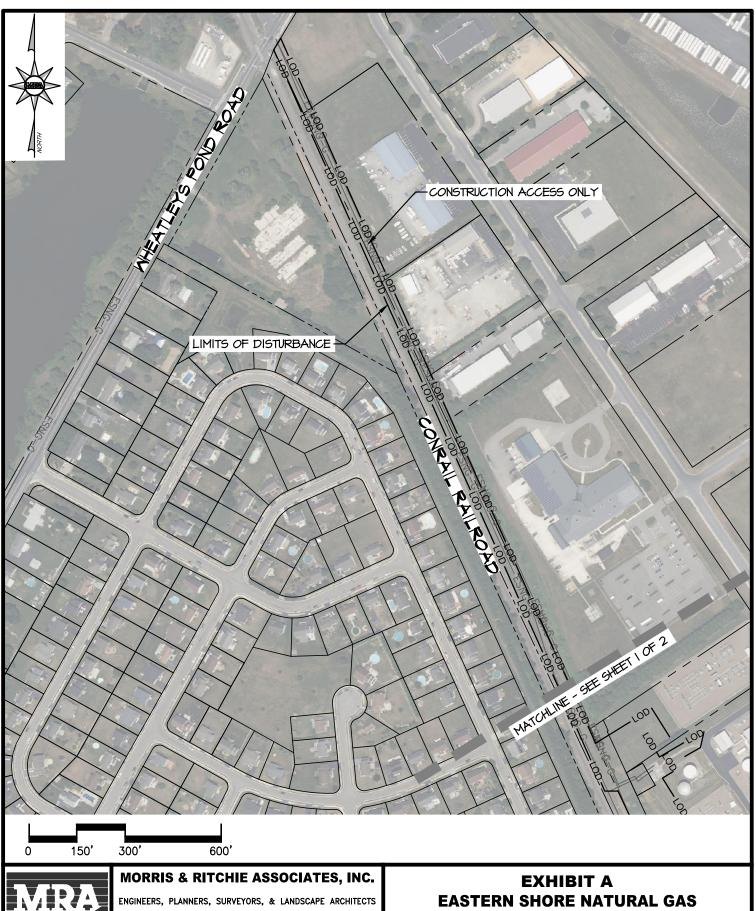
111 Ruthar Dr. Newark, Delaware 19711 (302) 326-2200

## **EASTERN SHORE NATURAL GAS**

ESNG 2024 ILI LOCATION 5A SKETCH TP: 30-002.00-001 TOWN OF CLAYTON, NEW CASTLE COUNTY, DE

SCALE: 1"=100' DATE: 5/15/2024 DRAWN BY: DXI REVIEW BY: CWB JOB NO. 22755X05 PG. 1 OF 1







111 Ruthar Dr. Newark, Delaware 19711 (302) 326-2200 ESNG 2024 ILI LOCATION 5B SKETCH
TP: 1-17-1800-1-409-1
TP: 1-17-1800-1-416
KENT COUNTY, DE

PG. 2 OF 2

SCALE: 1"=300' DATE: 5/15/2024 DRAWN BY: DXI REVIEW BY: CWB JOB NO. 22755X05