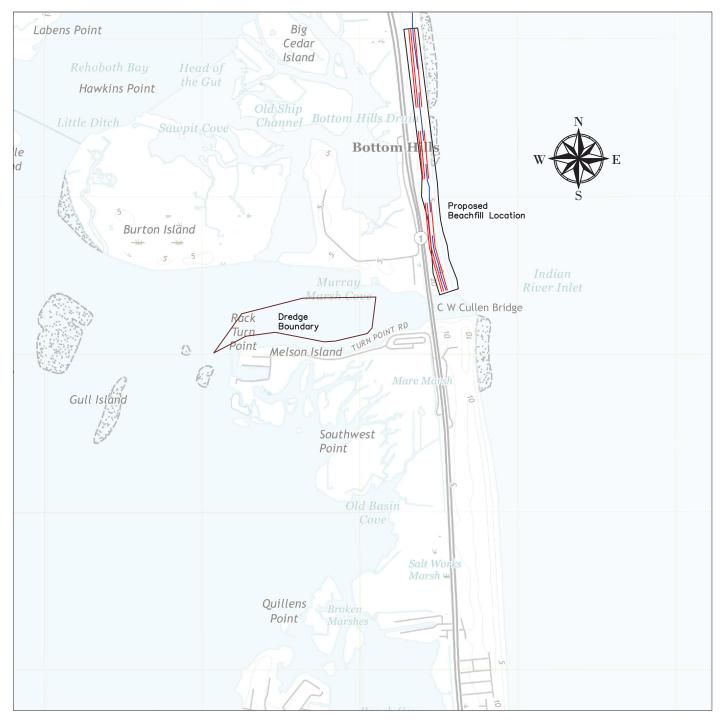
Indian River Flood Shoal Dredging and Beneficial Use Permit Plan Set



Scale: 1" = 2000' Date: 12/12/2023

Designed by: J. Faries, P.E.

Drawn by: J. Faries, P.E.

Checked by: J. French, P.E.

Sheet No. 1 of 4

Indian River Flood Shoal Dredging and Beneficial Use

Permit Plans

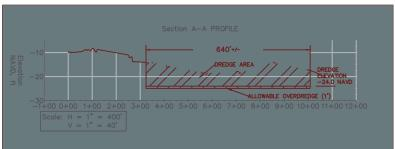
COASTAL SUSSX COUNTY, DELAWARE

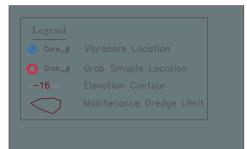


Division of Watershed Stewardship Shoreline and Waterway Section Dover Office 285 Beloer Blvd. Dover DE, 19904 Phone: (302) 730 - 902

Lower Office 901 Pilottown Rd Lower DE, 19938 Thonet (302) 855 — 7290







Scale: As Shown Date: 12/12/23	
Designed by:	J. Faries, P.E.
Drawn by:	J. Faries, P.E.
Checked by:	J. French, P.E.

2 of 4

Sheet No.

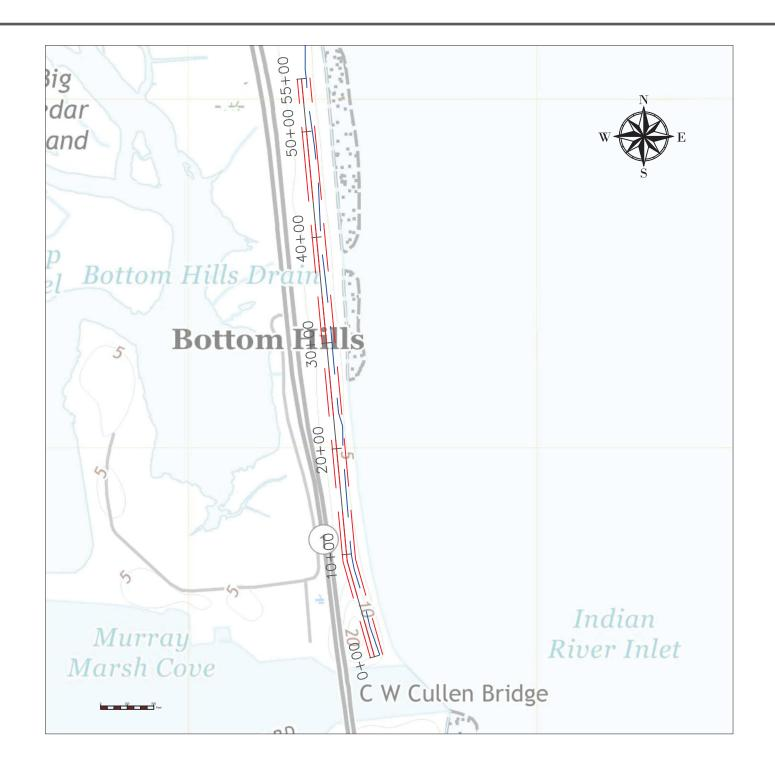
Indian River Flood Shoal Dredging and Beneficial Use Permit Plans

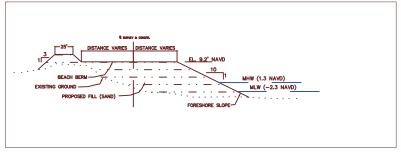
> COASTAL KENT COUNTY, DELAWARE



Division of Watershed Stewardship Shoreline and Waterway Section Dover Office 285 Beloer Blvd. Dover DE, 19904 Phone: (302) 739 - 992

Lowes Office 901 Pllottown Rd Lowes DE, 19988 Phones (302) 855 - 7290







Scale: As Show	vn Date: 12/12/23
Designed by:	J. Faries, P.E.

Drawn by: J. Faries, P.E.

Checked by: J. French, P.E.

Sheet No. 3 of 4

Indian River Flood Shoal Dredging and Beneficial Use Permit Plans

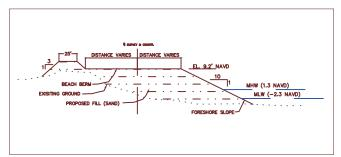
> COASTAL SUSSEX COUNTY, DELAWARE

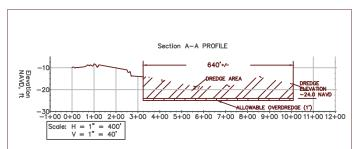


Division of Watershed Stewardship Shoreline and Waterway Section Dover Office 285 Beloer Blvd. Dover DE, 19904 Phone: (302) 739 - 982

Lowes Office 901 Plottown Rd Lowes DE, 19988 Phones (302) 885 - 7290







Scale: As Shown Date: 12/12/23

Designed by: J. Faries, P.E.

Drawn by: J. Faries, P.E.

Checked by: J. French, P.E.

Sheet No. 4 of 4

Indian River Flood Shoal Dredging and Beneficial Use Permit Plans

> COASTAL SUSSEX COUNTY, DELAWARE



Division of Watershed Stewardship Shoreline and Waterway Section Dover Office 285 Beloer Blvd. Dover DE, 19904 Phonet (302) 739 - 982

Lowes Office 901 Pllottown Rd Lowes DE, 19988 Phones (302) 855 - 7290